

SANLARC Parks and Amenities Guide

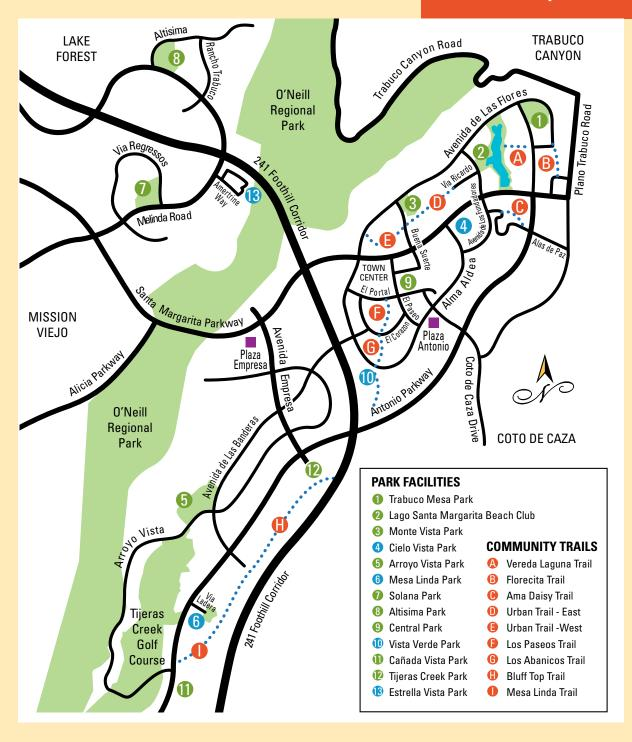
Your guide to SAMLARC's beautiful outdoor parks, trails and amenities

Welcome to SAMLARC

One of the greatest benefits of living in the SAMLARC community are the parks and amenities that are available to our residents. To assist our residents in becoming familiar with all SAMLARC has to offer for their recreational needs, SAMLARC has created a Parks and Amenities Guide. This comprehensive guide offers a thorough overview of SAMLARC owned and maintained parks, trails and amenities each of which brings unique elements contributing to the charm of the community.

The SAMLARC community offers the following parks and amenities which are described in detail in this guide.

- 13 Parks
- Four Pools
- A Beach Club with Lagoon
- A Man-Made Lake with Available Water Sports
- A Lakeshore Park with Fitness Stations
- Nine Trails
- Numerous Sports Fields
- Annual Community Events









Here's how to reserve and access the many beautiful SAMLARC parks and amenities

Reservations

Residents can reserve SAMLARC amenities in person or online at www.samlarc.org. Once residents have created an online account, they may check availability, reserve and pay for facilities 24 hours a day, seven days a week.

To reserve covered picnic areas, performance stages or Central Park's Grand Terrace and Amphitheater, contact the SAMLARC Business Office at (949) 709-0010. Inquiries regarding sports league information can also be directed to the SAMLARC Business Office.

SAMLARC's Beach Club Fiesta Room or Lakeshore Amphitheater can be reserved through the Beach Club Office at (949) 858-1390.

Gate Access ID

To acquire a Gate Access ID Card, which provides residents access to all amenities and community events, contact the SAMLARC Beach Club office at (949) 858-1390 or visit the SAMLARC website at www.samlarc.org for more information. Residents are required to provide their escrow statement, grant deed, or their SAMLARC assessment bill in person, along with a photo ID when applying for their card.

Contact Us

Phone: 949.709.0010

Email: asksamlarc@fsresidential.com Website: www.samlarc.org





IN THIS GUIDE

COMMUNITY AND SPORTS PARKS	
Altisima Park	4
Arroyo Vista Park	5
Cañada Vista Park	6
Central Park	
Lago Santa Margarita Beach Club	
and Lakeshore Park	8
Monte Vista Park	9
Solana Park	10
Tijeras Creek Park	11
Trabuco Mesa Park	12

NEIGHBORHOOD PARKS	
Cielo Vista Park	13
Estrella Vista Park	13
Mesa Linda Park	14
Vista Verde Park	14

TRAILS	
Ama Daisy Trail	15
Bluff Top Trail	15
Florecita Trail	15
Los Abanicos Trail	15
Los Paseos Trail	15
Mesa Linda Trail	15
Urban Trail – East	15
Urban Trail – West	15
Vereda Laguna Trail	15



ALTISIMA

30082 Melinda Road Number 8 on Inside cover Locator Map

Primary Users: Families, youth athletes, swimmers, tennis players and hikers

Parking: Lot includes 99 parking spaces

Size: 11.3 Acres

Altisima Park offers panoramic views of SAMLARC, most notably of the Saddleback Mountains. The park is ideal for hiking and sports teams along with a performance stage suitable for sports award ceremonies and other events. A junior-size Olympic pool is available for swimmers. With its sport fields, the park is frequently used by Little League baseball and AYSO soccer teams.



ALTISIMA AMENITIES:

- Jr. Olympic Pool with Wader Pool
- Two Soccer Fields
- Two Baseball Fields
- Two Lighted Tennis Courts
- Full Basketball Court with Lights
- Playground with Shade Structure Geared for Ages 5 to 12
- Tot Lot with Shaded Structure Geared for Ages 2 to 5
- Fully-Covered Picnic Area with Two Big Barbecues and Three Long Tables
- Three Open Picnic Areas
 Area 1: Three Barbecues and
 Three Tables
 Area 2: Two Barbecues and
 Two Tables
 Area 3: Nine Barbecues and
 Nine Tables



Primary Users: Families, swimmers, tennis enthusiasts, walkers, runners and youth athletes **Parking:** Lot includes 76 parking spaces with additional parking available on Avenida de las Banderas

Size: 8.4 Acres

Located on the corner of Arroyo Vista and Banderas, this park is used by the surrounding neighborhood, local schools and community as well as Little League baseball, AYSO soccer and the local swim club. In addition to its many amenities, Arroyo Vista Park provides an easy, winding concrete path for walkers and runners.



<u>ARROYO</u> VISTA

29661 Avenida de las Banderas NUMBER 5 ON INSIDE COVER LOCATOR MAP

ARROYO VISTA AMENITIES:

- Jr. Olympic Pool with Wader Pool
- Two Soccer Fields
- Two Baseball Fields
- Three Lighted Tennis Courts
- Sand Volleyball Court
- Playground Geared for Ages 5 to 12
- Fully Covered Picnic Area
- Two Big Barbecues and Three Long Tables
- Two Open Picnic Areas Area 1: Four Tables Area 2: Five Barbecues and Five Tables



CAÑADA VISTA

NUMBER 11 ON INSIDE COVER LOCATOR MAP

24328 Antonio Parkway

Primary Users: Youth athletes

Parking: Lot includes 116 parking spaces

Size: 6 Acres

The Cañada Vista Park and sports fields are located off of Antonio Parkway on the border of Rancho Santa Margarita and Las Flores. AYSO soccer and Little League baseball are frequent users of this park. Nearby, the City of Rancho Santa Margarita offers a dog park and skate park located directly next to the Cañada Vista sports fields.





CAÑADA VISTA AMENITIES:

- Two Soccer Fields
- Two Baseball Fields
- Open Picnic Area with Five Tables





Primary Users: Families, arena soccer athletes, picnickers, walkers and runners

Parking: Lot includes 10 parking spaces with additional parking available on La Miranda

and Buena Suerte and in front of the Civic Center

Size: 8.5 Acres

Central Park is known as the recreational hub of the Rancho Santa Margarita community. This park includes special amenities such as the Grand Terrace, a popular wedding location, and a children's web shaped dome called Pentaweb. In addition, SAMLARC's arena, one of the only indoor soccer arenas in the area, is located in Central Park. The arena floor was designed with a flexible soft mat, which assists in decreasing chances for injury.

Central Park is close to the Rancho Santa Margarita Library and the Civic Center that includes the Bell Tower Regional Community Center with the Francesca Aloise DeBellis' Bocce Ball Court, City Hall and the Towne Center for shopping and eating.



CENTRAL 30842 La Miranda

NUMBER 9 ON INSIDE COVER LOCATOR MAP

CENTRAL AMENITIES:

- Soccer Arena
- Amphitheater
- Grand Terrace
- Two Playgrounds Geared for Ages 5 to 12
- Two Tot Lots Geared for Ages 2 to 5
- · Children's Pentaweb
- Two Open Picnic Areas:
 Area 1: Six Barbecues and Six Tables
 Area 2: Six Barbecues and Six Tables





LAGO SANTA MARGARITA
BEACH CLUB AND LAKESHORE

21472 Avenida de Los Fundadores NUMBER 2 ON INSIDE COVER LOCATOR MAP **Parking:** Lot includes 37 parking spaces with additional parking available on Avenida de los Fundadores. Lot located off of the Lakeshore Amphitheater includes 19 parking spaces

AMENITIES:

BEACH CLUB AMENITIES:

- Four Feet Deep Sandy Lagoon
- Two Sand Volleyball Courts
- Boat Rentals
- Surrey Bike Rentals
- Fiesta Room
- Covered Picnic Area
- Eight Tables
- Two Open Picnic Areas
 Area 1: Eight Tables
 Area 2: 18 Tables and 17 Barbeques

LAKESHORE AMENITIES:

- Amphiteater
- Man-Made Lake
- 1.1 Mile Path Around the Lakeshore
- Five Workout Stations
- Fishing Stations

Beach Club: Lago Santa Margarita Beach Club brings the "beach" to Rancho Santa Margarita with a sandy four-foot deep lagoon. During the summer, the Beach Club offers pedal boats, water trikes, single and double kayaks, surrey bikes, sand volleyball courts along with numerous picnic areas and barbeques throughout the Beach Club. The Fiesta Room features a lake view patio and can be reserved for parties and events. Room capacity is 42 and can be booked up to six months in advance.

Lakeshore: Lakeshore includes an outdoor gym with fitness stations and a 1.1 mile path that wraps around the Lake for a total workout. Grassy areas and numerous benches are available for fishing stations and enjoying the view. In addition, the Lakeshore amphitheater can be reserved for weddings and events on the Lake. SAMLARC contributes to ensuring a clean environment with the placement of doggy bag dispensers throughout the park for residents and their pets.





Primary Users: Athletes, swimmers, walkers and runners

Parking: Lot includes 32 parking spaces with additional street parking available on Buena

Suerte

Size: 6.9 Acres

Monte Vista Park is located on Buena Suerte off Avenida de Las Flores with the closest pool in proximity to the SAMLARC Beach Club, making it a popular park during the summer. The park offers a tot lot, basketball courts, soccer fields and playgrounds that are spread out throughout the 6.9 acre park. Residents can enjoy the unique and expansive layout of Monte Vista to engage in different activities without overlap.





MONTE VISTA

21682 Buena Suerte
NUMBER 3 ON INSIDE COVER LOCATOR MAP

MONTE VISTA AMENITIES:

- Jr. Olympic Pool with Wader Pool
- 2 Soccer Fields
- 2 Tennis Courts
- Full Basketball Court
- Playground Geared for Ages 5 to 12
- Three Open Picnic Areas

Area 1: Three Barbecues

and Three Tables

Area 2: Three Tables

Area 3: Three Tables



SOLANA

21601 Via Regressos NUMBER 7 ON INSIDE COVER LOCATOR MAP **Primary Users:** Families, swimmers and young athletes

Parking: Lot includes 70 parking spaces

Size: 11.9 Acres

Located directly next to the elementary school, this park is one of SAMLARC's largest. Solana Park provides an environment for the whole family. Residents can spend the day poolside, the playground entertains young children and barbeque facilities are available for cooking. Throughout the school season, Little League baseball and AYSO soccer use Solana's open fields.



SOLANA AMENITIES:

- Jr. Olympic Pool with Wader Pool
- Two Soccer Fields
- Two Baseball Fields
- Half Basketball Court
- Playground Geared for Ages 5 to 12
- Tot Lot Geared for Ages 2 to 5
- Fully Covered Picnic Area
- Two Big Barbecues and **Three Long Tables**
- Two Open Picnic Areas Area 1: Six Barbecues and **Six Tables** Area 2: Three Barbecues and **Three Tables**



Primary Users: Youth athletes Parking: Lot includes 26 spaces

Size: 4 Acres

Located behind Tijeras Creek Elementary School, this is one of SAMLARC's most widely used parks. Lighted fields allow athletes to play and practice at night. The park also offers shaded playground structures, views of the foothills and trails that wind down to Tijeras Creek Road.





TIJERAS CREEK

23082 Avenida Empresa NUMBER 12 ON INSIDE COVER LOCATOR MAP

TIJERAS CREEK AMENITIES:

- Soccer Field
- Three Baseball Fields
- Playground with Shaded Structure Geared for Ages 5 to 12
- Tot Lot with Shaded Structure Geared for Ages 2 to 5
- Semi-Covered Picnic Area **Three Tables**
- Open Picnic Area **Three Barbecues and Three Tables**



TRABUCO MESA

31504 Avenida de Las Flores NUMBER 1 ON INSIDE COVER LOCATOR MAP

Primary Users: Families and young athletes

Parking: Lot includes parking spaces with additional street parking available on Las Flores,

Antonio Parkway and Vereda Laguna

Size: 11.9 Acres

Home to the Rancho Trabuco Girls softball and AYSO soccer, this outlying park attracts residents from all over SAMLARC. Trabuco Mesa Park is located at the North end of Antonio Parkway and Las Flores. The park's wide open fields and abundant picnic areas make this a great park for picnic gatherings. The park offers soccer and baseball fields, lighted tennis courts as well as basketball courts.






TRABUCO MESA AMENITIES:

- Three Soccer Fields
- Four Baseball Fields
- Three Lighted Tennis Courts
- Amphitheater
- Full Basketball Court and Side Court
- Playground Geared for Ages 5 to 12
- Semi-Covered Picnic Area **Three Barbecues and Nine Tables**
- Three Open Picnic Areas Area 1: Four Barbecues and **Four Tables**

Area 2: One Barbecue and **Eight Tables**

Area 3: One Barbecue and

Two Tables



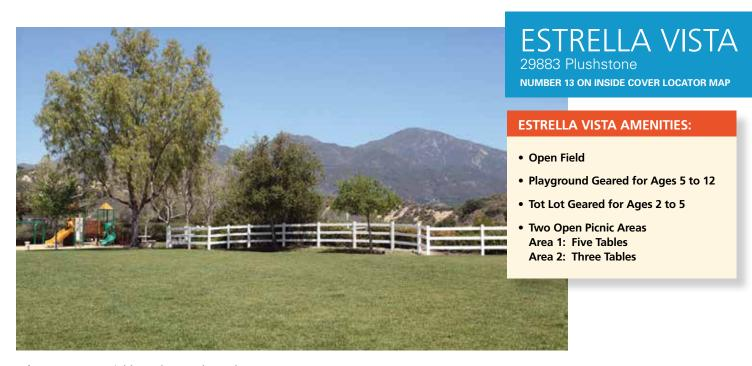
Primary Users: After hours school students and neighbors

Parking: Lot includes 22 parking spaces with additional parking on Avenida de los

Fundadores

Size: 2.5 Acres

Cielo Vista is a good choice for an afternoon in the park with the kids. Located next to the elementary school, this park is used by children mainly during after school hours.



Primary Users: Neighbors close to the park Parking: Estrella Vista offers 99 parking spaces

Size: 2.1 Acres

Estrella Vista Park offers a quiet open area for neighbors to bring children to play on the playground, tot lot and open field.

MESA LINDA

29546 Via Ladera

NUMBER 6 ON INSIDE COVER LOCATOR MAP

MESA LINDA AMENITIES:

- Two Lighted Tennis Courts
- Half Basketball Court
- Sand Volleyball Court
- Playground Geared for Ages 5 to 12
- Fully Covered Picnic Area
- Two Big Barbecues and One Long Table
- Two Open Picnic Areas
 Area 1: Two Barbecues and
 Four Tables
 Area 2: One Barbecue and

Five Tables



Primary Users: Local neighbors, tennis and volleyball athletes

Parking: Street parking is available on Via Ladera

Size: 2.1 Acres

Mesa Linda is tucked away in a cul-de-sac off of Antonio Parkway, serving as a quiet sanctuary to the local neighborhood. Take advantage of the many amenities this park has to offer including a covered picnic area, volleyball court, half basketball court and lighted tennis courts.

VISTA VERDE

22576 Alma Aldea

NUMBER 10 ON INSIDE COVER LOCATOR MAP

VISTA VERDE AMENITIES:

- Softball Field
- Playground Geared for Ages 5 to 12
- Picnic Area: Four Tables



Primary Users: Families, softball athletes and children

Parking: A lot includes 18 parking spaces with additional street parking available on

El Prado and Los Alamos

Size: 3.5 Acres

This park serves the local Little League baseball teams and Pop Warner football teams during their sport seasons.

TRAILS

Ama Daisy

0.13 Mile

Concrete Trail

Located off Alas de Paz connecting to Ama Daisy. Letter C on inside cover locator map.

Bluff Top

0.86 Mile

Dirt Trail

Located off Avenida Empresa behind Tijeras Creek Park. Connects to the Mesa Linda Trail. Letter H on inside cover locator map.

Florecita

0.12 Mile

Concrete Trail

Located off Florecita near Trabuco Mesa Park. Letter B on inside cover locator map.

Los Abanicos Trail

0.40 Mile

Concrete Trail

Located off El Corazon to Antonio Parkway Connects to the Los Paseos Trail. Letter G on inside cover locator map.

Tot Lot Geared for Ages 2 to 5

Los Paseos

0.19 Mile

Concrete Trail

Between El Corazon and El Portal.

Connects to the Los Abanicos Trail. Letter F on inside cover locator map.

Tot Lot Geared for Ages 2 to 5

Mesa Linda

0.73 Mile

Concrete Trail

Located Off Antonio Parkway behind Mesa Linda Park. Connects to the Bluff Top Trail. Letter I on inside cover locator map.

Urban - East

0.33 Mile

Concrete Trail

Between Avenida de los Fundadores and Buena Suerte.

Connects to the Urban Trail – West.

Letter D on inside cover locator map.

Tot Lot Geared for Ages 2 to 5, shared with

Urban Trail - West.

Urban - West

0.27 Mile

Concrete Trail

Between Buena Suerte and Avenida de

Las Flores.

Connects to the Urban Trail – East.

Letter E on inside cover locator map.

Tot Lot Geared for Ages 2 to 5, shared with Urban Trail – East.

Vereda Laguna

0.15 Mile

Concrete Trail

Located off Antonio Parkway connecting to the Lakeshore. Letter A on inside cover locator map.



Rancho Santa Margarita Landscape and Recreation Corporation

> 22342A Avenida Empresa, Suite 102A Rancho Santa Margarita, CA 92688

Presorted First Class U.S. Postage **PAID** Santa Ana, CA Permit 949



SAMLARC is managed by FirstService Residential



STAY CONNECTED. SAMLARC's facebook page features the latest events, closures, project updates and more. To connect via newsfeed, "like" our page. Having trouble? Visit www.samlarc.org to link directly.

